CHARACTER & DENTITY

GROUP 1

Graver

woodl walks

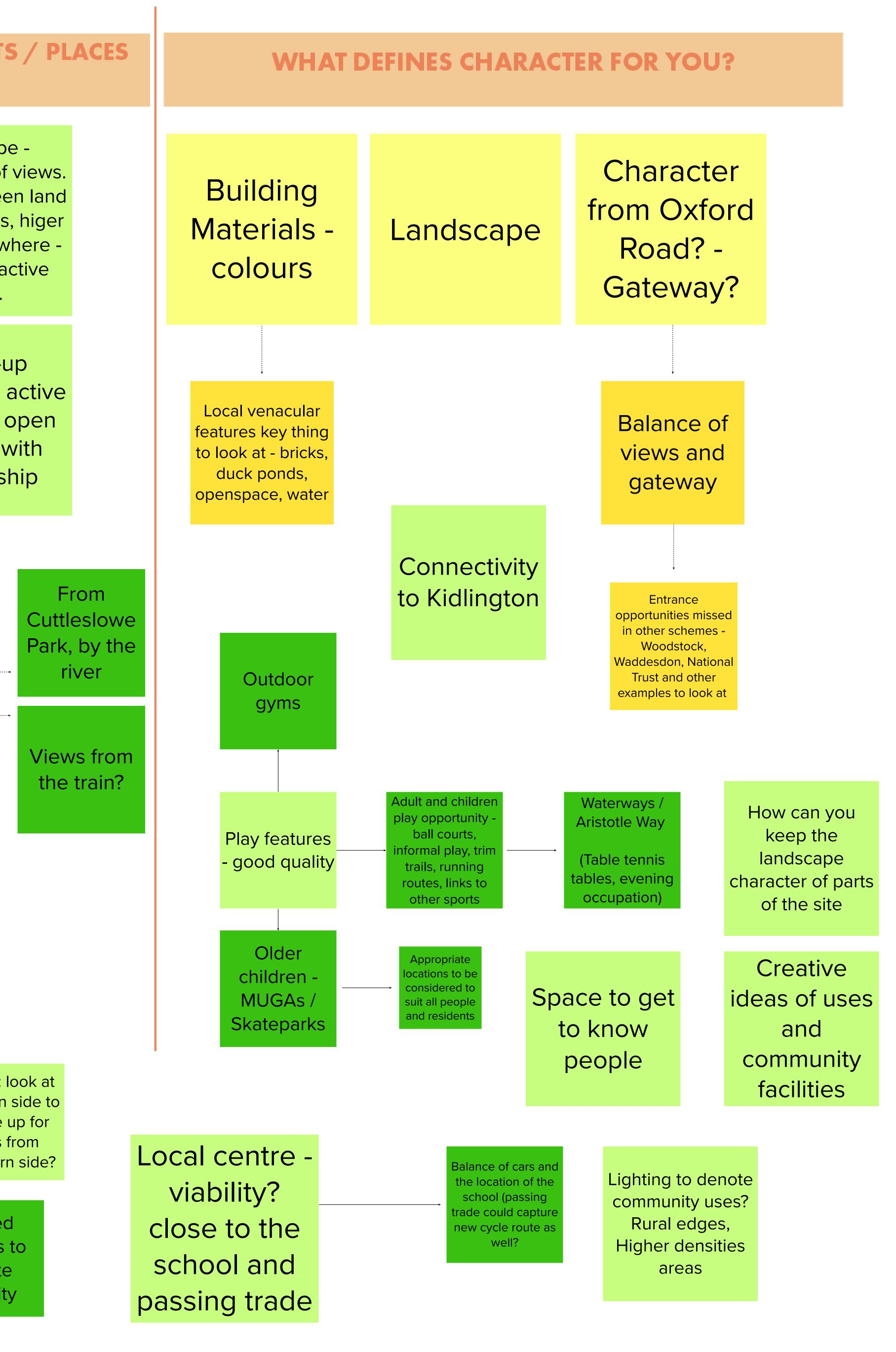
consic

boardwa

ARE THERE ANY OTHER SITES/ DEVELOPMENTS / PLACES WE SHOULD LOOK AT?

Creativity with green spaces, what they look like / work with other spaces?	next door scheme is unattractive - not relating to anything in area just Barton Park	UK or Abroad?	Landscape importance of v Retaining green in best places, i density elsewh helps with act travel.
	Barton Park - frontage treatment (view from the main road) How not to?	Views across the site and the greenbelt for all.	Joined-up thinking on ad travel and op spaces - wi stewardshi
community hub Openspace in Barton Park is a real success	Colour and design - unattractive blocks (dark grey bricks - colours not of the area)	Views across Cherwell Valle really importa - retain key views	ey
Different density areas with different uses to encourage different community areas	Villages - Woodstock and Kidlington. Low level buildings on edg Family 2- storey to b included.	local area	Hidden Hidden gem? Going North - character defined by bridge to park.
Hill - land and	Introduce i water in o scheme G	important cha pportunity. re rand lodge betw	v does racter late een 6a d 6b
alks to der? Used and cherished by local community	<pre>existing rights view of way and</pre>	ked to ws and neability	spaces to

PR6A LAND EAST OF OXFORD ROAD Enquiry by Design - Session 1B




CHARACTER & DENTITY

HOW SHOULD CHARACTER BE DEFINED? - SOME EXAMPLES



Public Realm Design



Landscape Areas



Heritage / Historic Buildings



Public Art / Art Trail



Allotments / **Community Uses**



Lighting / Light Trails / Colours



Local Identity




Neighbourhoods




Fencing / Gates / Windows



PR6A LAND EAST OF OXFORD ROAD Enquiry by Design - Session 1B



Way-finding



Density and Building Heights



Mix of Uses / Employment / Residential




Local Identity



Building Typologies (Flats / Terraces)



Building Frontages



Materials Palette / Brick



Hierarchy of Roads



Parking/ Parking